

# Eastside Rail Corridor Regional Trail 2018 Bellevue Neighborhoods Conference

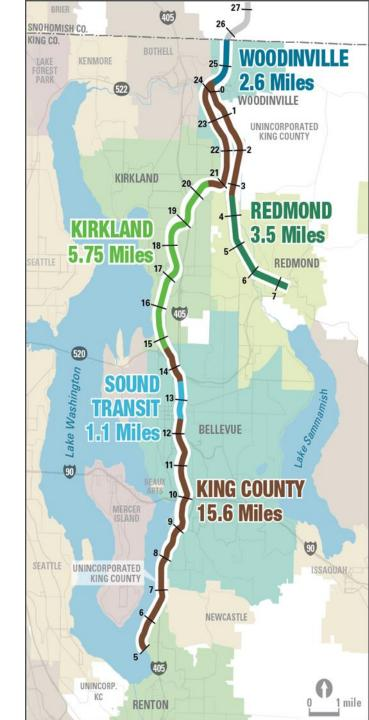


# Workshop Agenda

- 2:10pm— Welcome Orientation to Session
- 2:15-2:35— PowerPoint presentation
- 2:35 2:50—General Questions Answered at Wall Maps
- 2:50-3:10—Feedback at breakout stations
   Where you live, how you would like to access the trail
  - Station 1: Kirkland to NE 12<sup>th</sup> St
  - Station 2: NE 12<sup>th</sup> St to I-90
  - Station 3: I-90 to Renton
  - Station 4: What is the trail like? Trail design, trailheads & connections
- 3:10-3:15—Wrap up

# **ERC Vision for Corridor**

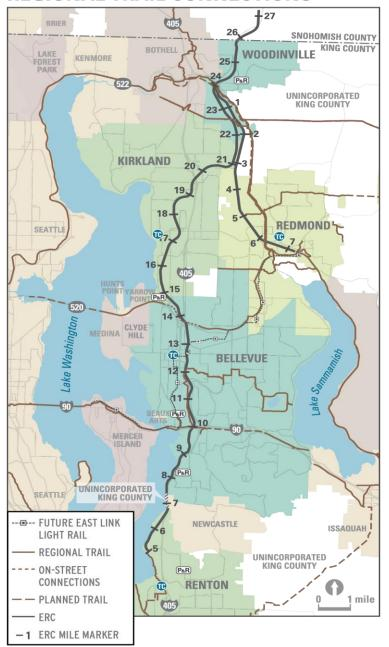





# Connecting the Eastside-Trails, homes, jobs, transit

- ERC links existing and regional trails
- A continuous network serving over 350,000 residents within Eastside, and over 1 million when considering connections across the lake
- Core business districts of Renton,
   Bellevue, Kirkland, Woodinville, and
   Redmond
- Transit connections:
  - East Link Light Rail at Wilburton and Spring District
  - Rapid Ride on NE 8<sup>th</sup> Street
  - South Kirkland P&R

#### REGIONAL TRAIL CONNECTIONS



# King County ERC Trail Master Plan



- Final Master Plan and EIS Published July 2016
- Find it online at: www.kingcounty.gov/erc

## **Corridor Segments**

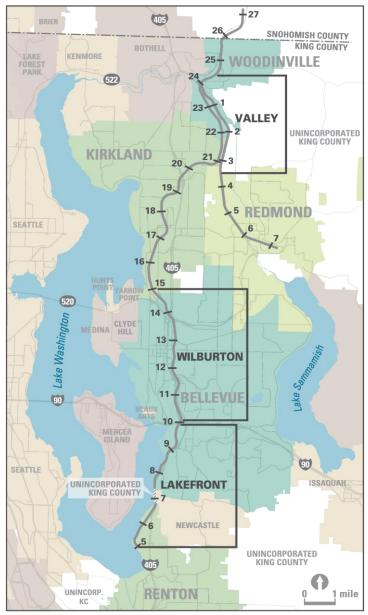
### **King County Trail Segments:**

- Lakefront Renton to I-90
  - Most residential segment with Lake Washington views
  - Connects the Lake Lanes and Newport Shores to Downtown
- Wilburton I-90 to 108<sup>th</sup> Ave NE
  - Most urban and commercial, major redevelopments
  - Major bridge structures needed
  - Trail alongside East Link Light Rail in northern section
- Valley –To Woodinville and Spur to Redmond
  - Most rural and passes through agricultural valley with numerous wineries
  - Connection opportunities between Kirkland and Redmond

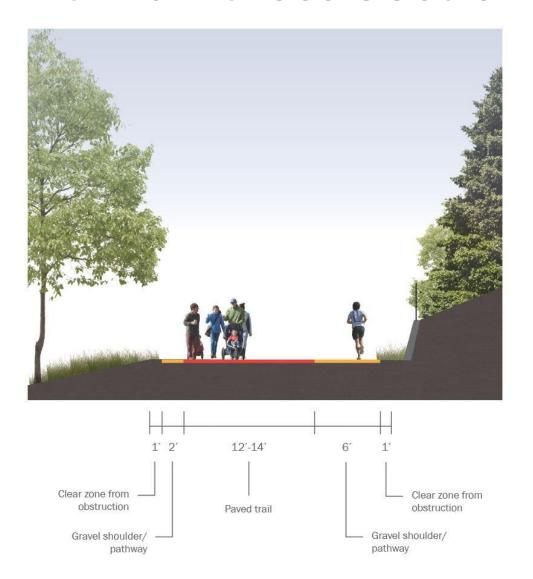
#### **Cross Kirkland Corridor**

#### **Redmond Central Connector**

#### **EASTSIDE RAIL CORRIDOR SEGMENTS**



# **ERC Trail Cross Section**

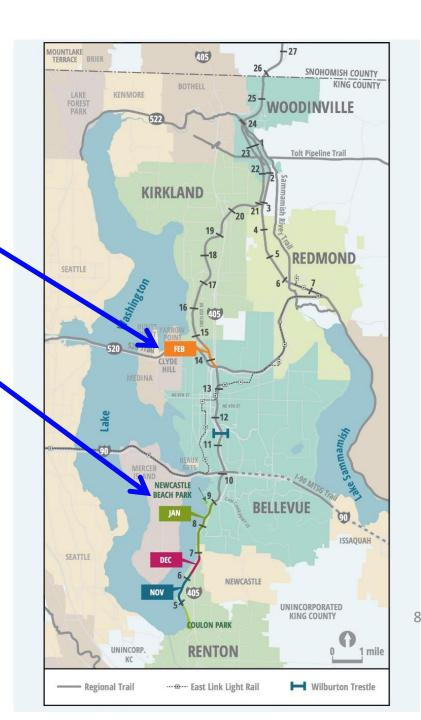


# Interim Trail Grand Opening May 2018

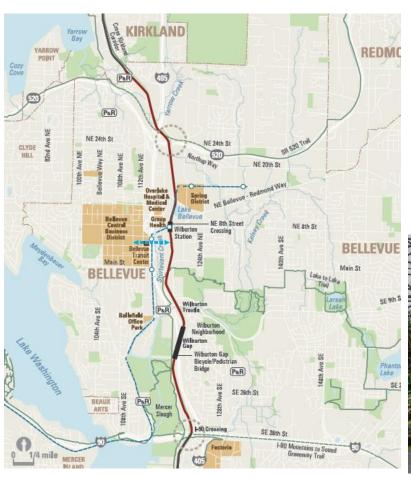
- From Cross Kirkland Corridor at 108<sup>th</sup> Ave NE to SR 520- 1 Mile KC+1/2 Mile ST to 120<sup>th</sup> Ave
- From Gene Coulon Park to Newcastle Beach Park- 4 Miles



Interim trail, just south of 108<sup>th</sup> Ave NE



## Wilburton Segment Design: 2017-2019

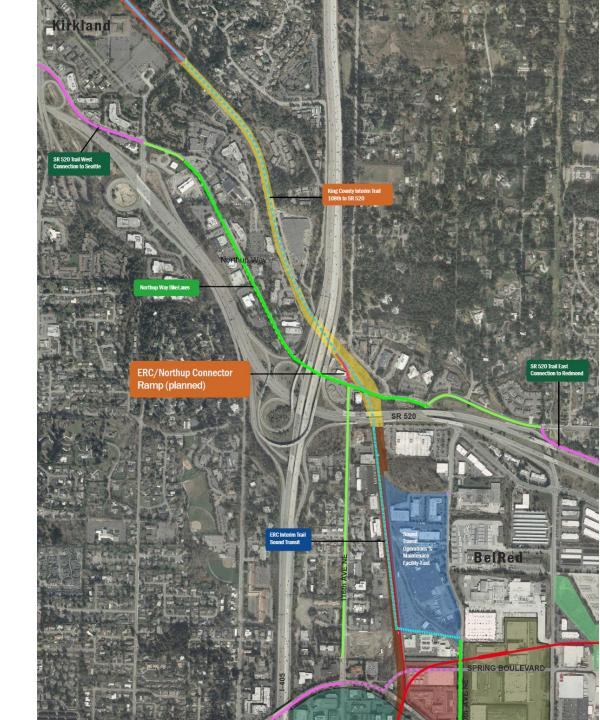


- Most urban and dynamic portion of the trail including:
  - Historic Wilburton Trestle
  - Connections to SR 520 and I-90 Trails
  - Major crossings and bridges over I-90, I-405, NE 8<sup>th</sup> Street and others
  - At the heart of the redeveloping Wilburton area
  - Connections to East Link Light Rail Stations, Spring District
- Public and stakeholder engagement throughout 2018



# Northup Way and 520 Trail Connector

- Will Link to East-West SR520 Bike Trail/ Northup Way Bike Lanes
- Connection to 116<sup>th</sup>
   Ave NE and
   Downtown Bellevue



# **ERC Trail and the Spring District**



ERC Trail at the Sound Transit Operations and Maintenance Facility East (OMF-E)



Spring District, Wright Runstad



Global Innovation Exchange (GIX)

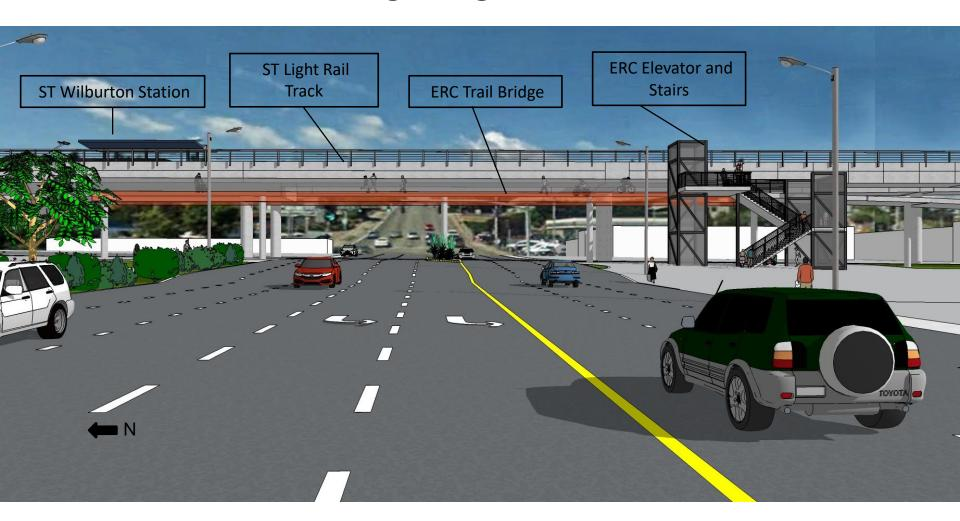


REI Headquarters Rendering – Bellevue Spring District

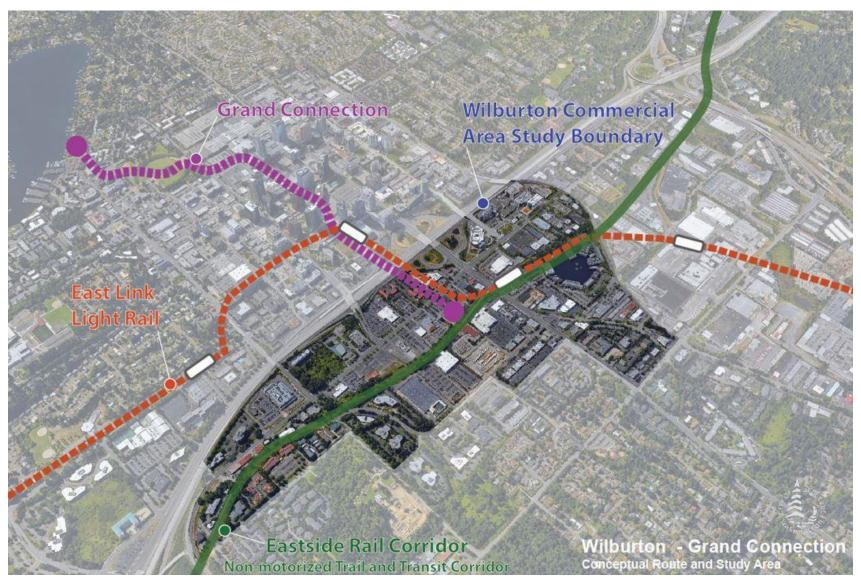
## **NE 8th Street Crossing Design: 2017-2019**



## **NE 8th Street Crossing Design: 2017-2019**



# ERC: The Spine through Bellevue's Wilburton District



# **ERC** and the Grand Connection



## Wilburton Trestle and I-405 Crossing







# I-405 and the Lake Washington Loop Trail

- 2.5 miles of trail in the ERC between Coal Creek Parkway and Ripley Lane
- Anticipated construction July
   2019 December 2020



# **Questions?**

**Erica Jacobs** 

erica.jacobs@kingcounty.gov

**Curt Warber** 

curt.warber@kingcounty.gov

www.kingcounty.gov/eastsiderailcorridortrail



